

TOWN OF HORIZON CITY Planning and Zoning Commission Staff Report

Case No.: ZRZ23-0001

Application Type: Rezoning

P&Z Hearing Date: November 20, 2023 **Staff Contact:** Art Rubio, Planner

915-852-1046 ext. 407; arubio@horizoncity.org

Address/Location: 460 Kenazo Dr.; South of Eastlake Blvd. and East of Kenazo Dr.

Property ID No.:

Legal Description: Lot 1, Block 3, Kenazo Estates Unit 2, Town of Horizon City, El Paso

County, Texas

Property Owner(s): Pebble Hills Plaza, LTD

Applicant: Conde Inc. **Nearest Park:** Horizon Mesa

Nearest School: Horizon Middle School & Dessert Hills Elementary (CISD)

SURROUNDING PROPERTIES:

	Zoning	Land Use
N	C-1 (Commercial)	Vacant
E	PUD (Planned Unit Development)	Vacant
S	PUD (Planned Unit Development)	School & Commercial Sites
W C-2 (Commercial) & A-1		Vacant
	(Apartment)	

LAND USE AND ZONING:

	Existing	Proposed
Land Use	Vacant	Commercial
Zoning	C-1	Commercial Development

Application Description:

The applicant is requesting to rezone approximately 6.634 of land that is currently vacant. The subject property is currently zoned C-1 (General Commercial) and is proposed to be rezoned as C-2 (Heavy Commercial) to allow for the following uses that would not be permitted on C-1 or would require a Specific Use Permit:

- 1. Funeral Home (without crematorium)
- 2. Service station (oil change and minor repair services).
- 2. Restaurant (deriving more than 75% of Gross Revenue from sale of alcoholic beverages).
- 3. Recreation and entertainment.
- 4. Self-storage warehouse.
- 5. Print and copy shop.
- 6. Private club/ lodge or meeting hall.

Notice:

In accordance with Section 211.007 of the Texas Local Government Code, notices of the November 20, 2023, public hearing for the rezoning request were sent to those property owners within 200 feet of the subject property on October 30, 2023, then posted in the El Paso Times Newspaper on October 30, 2023. In addition, the applicant is required to erect signs notifying the public of the proposed rezoning on the site proposed for rezoning fifteen (15) days prior to the Planning and Zoning Commission public hearing. Staff has confirmed that the sign has been up 15 days prior to the P&Z public hearing.

<u>Shaping Our Horizon:2030 A Comprehensive and Strategic Plan – Future Land Use Map Designation:</u>

Horizon City Shaping Our Horizon: 2030 Comprehensive and Strategic Plan designates this property as Multi-Family. There are existing C-2 zoned properties to the west and north of the subject property. Portions of the Multi-Family designated area have transitioned to C-2 zoning district to the north and west of the subject property.

Staff Recommendation:

Staff recommends **APPROVAL** of the zone change from C-1 to C-2 in support of a variety of commercial uses proposed as those services and goods are needed in the community. The subject property is located adjacent to a major arterial and compatible C-2 commercial zoning districts to the north, west, and south of the subject property.

Planning Division Comments:

If the zone change is approved and the applicant chooses to install a crematorium, approval of a Specific Use Permit would be required.

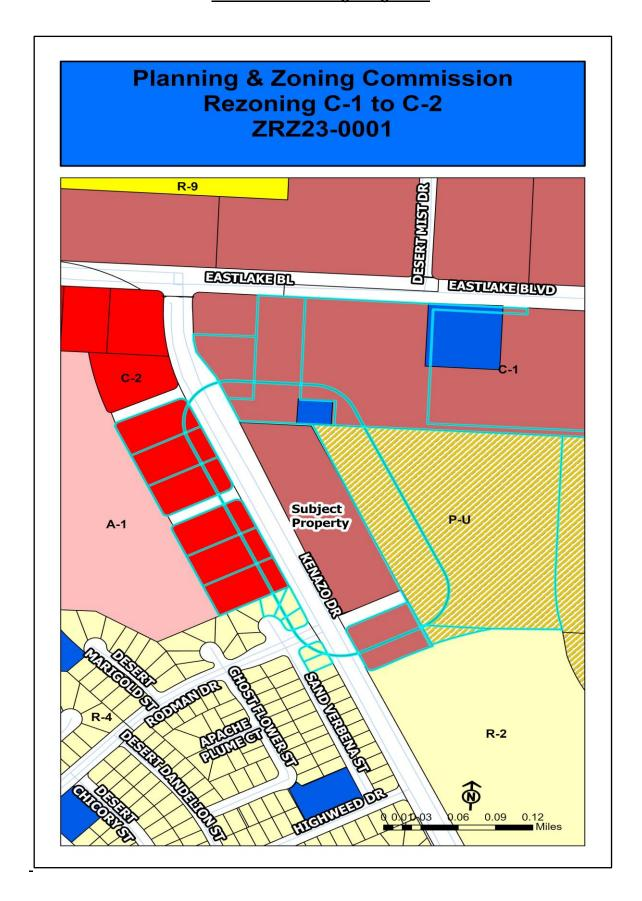
Options available to the Planning and Zoning Commission:

The Planning and Zoning Commission may consider the following options and additional requirements that it identifies when reviewing this Rezoning application:

- 1. Recommend approval of the request for a rezoning to C-2 Zoning District as stated.
- 2. Recommend approval of the request for rezoning as stated, including any modifications to bring the rezoning into conformance with the Zoning Ordinance and the Vision 2030: Comprehensive and Strategic Plan.
- 3. Recommend denial of the Applicant's request for rezoning finding that it is not in conformance with the Zoning Ordinance and/or the Vision 2030: Comprehensive and Strategic Plan.
- 4. Recommend a set postponement should the Commission determine it is not prepared to make a final recommendation, the applicant requests a postponement or if the Commission needs additional information to make a final recommendation.

Attachments:

- 1 Zoning Designation Map
- 2 Aerial Map
- 3 Future Land Use Map (Comp Plan)
- 4 Zonina Plan
- 5 Plot Plan
- 6 Application

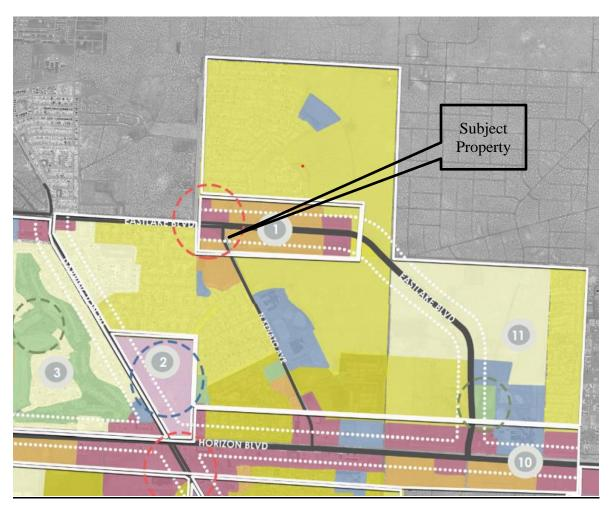


Attachment 2: Aerial

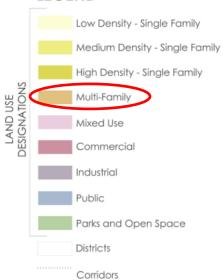
Planning & Zoning Commission Rezoning C-1 to C-2 ZRZ23-0001



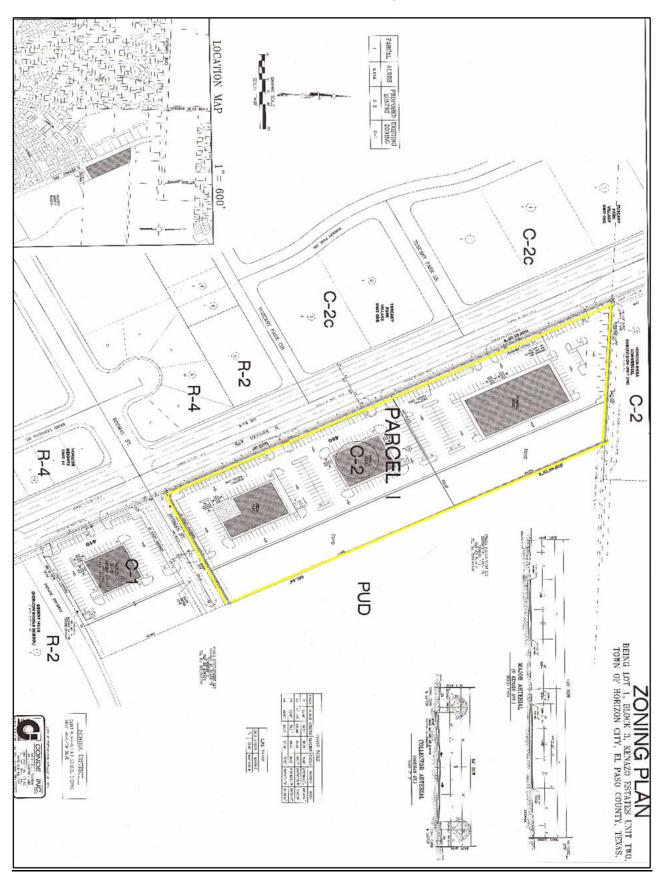
Attachment 3: Future Land Use Map



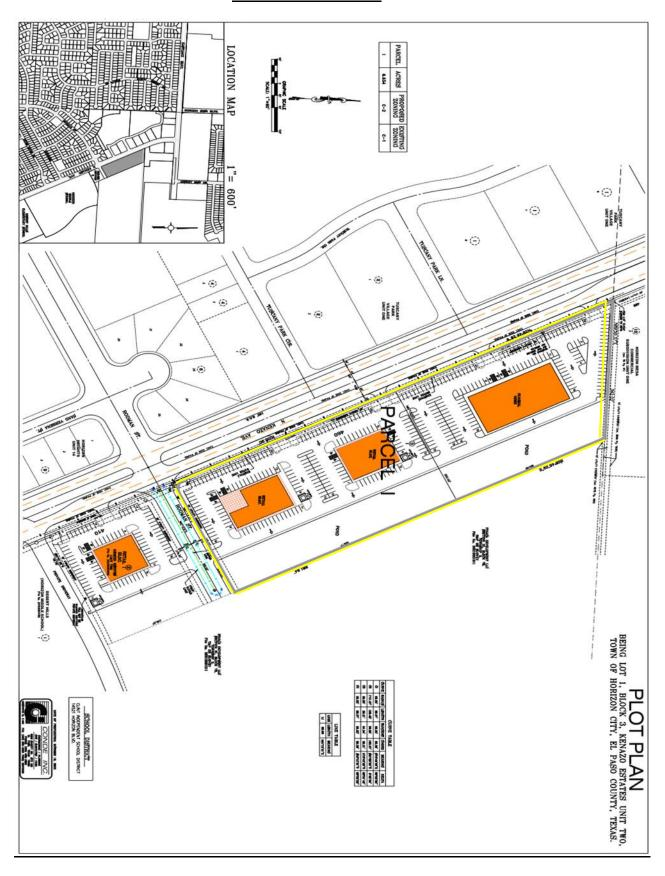
LEGEND




Attachment 4: Conceptual Zoning Plan



Attachment 5: Plot Plan



Attachment 6: Application



REZONE APPLICATION

1. Owner of Record: Pebble Hills Plaza, LTD							
420 Montana Ave., El Paso,	TX 79902	915-592-02	83 cconde@condeinc.com				
(ADDRESS)	(ZIP)	(EMAIL)					
2. Applicant Conde, Inc. Is applicant also the Owner? Yes No							
Contact Person Conrad Conde							
6080 Surety Dr., Ste. 100 El Paso, TX 79905 (915) 592-0283 cconde@condeinc.com							
(ADDRESS)	(ZIP)	(PHONE)	(EMAIL)				
3. PARCEL ONE							
Site Address/Location Kenazo Ave.							
Legal Description:1	3	Kenazo Estates	Unit Two				
PARCEL TWO	(Block)	(Subdivision Name)					
Site Address/Location							
eral Description							
(Lot) (Block) (Subdivision Name)							
If the legal description of the complete tracts or if plat is not available, attached are the <i>required Metes</i> & Bounds Description & survey map(s)? Yes No 4. Briefly explain why you request to rezone? To allow for Commercial uses.							
5. Land's Presents Use: Vacant	r 10 anow	of Commercial uses.					
Land Vacant V Lot size Str	ucture C Struct	ro'c cizo	Zone <u>C-1</u> Inown date the structure was occupied? N/A				
Land's Proposed Use: Commerci							
			Proposed Zone Use C-2				
Will you be making any improvements to th	e existing lot or st	ructure? Yes No This	request includes Site Development Plans for approval? Yes No				
		1					
NOTICE: Applicant is responsible for a	Il expenses incur	red by the City in connection	with the Rezone Application request, including but not limited to				
attorney's rees, engineering rees and pu	blication. Addition	al charges will be invoiced sep	arately and shall be paid to the Town prior to City Council action.				
Applicant's Signature							
1							
10 110							
6. Signatures:							
(OWNER'S SIGNATURE)			lan Malooly				
(OWNER'S SIGNATURE)	1	(Ow	VER'S PRINTED NAME))				
Conrad Conde							
(APPLICANT'S SIGNATURE) (APPLICANT'S PRINTED NAME)							
FEE SCHEDULE: (NON-REFUNDABLE)							
\$300 - UP TO 1.0 ACRES	\$450 - 30.1	ACRES TO 50 ACRES	Application & Submittals Due Date:				
\$350 - 1.1 ACRES TO 10 ACRES		ACRES TO 75 ACRES	P&Z Scheduled Mtg. Date:				
\$400 -10.1 ACRES TO 30 ACRES		ACRES AND UP	City Council Scheduled Date: Application Received By:				
EL PASO TIMES PUBLISHING FEE		INEERING FEE	Date Application Rec'd:				
APPROXIMATELY \$460	A PPROXIMAT	ELY \$60 PER 1/2 HOUR					

Please see reverse side for list of items required at time of submitting REZONING application.

Page 1 of 2 Revised 03/01/19